Appendix 2.

Landowner consent letters

The Planning Department
Laois County Council
Áras an Chontae,
Portlaoise
Co. Laois
R32 EHP9

Date: 3/057 2024

Dear Sirs.

Re:

Planning Application by Statkraft Ireland

Proposed Renewable Energy Project development in the townlands of Barranaghs, Garryhinch, Annamore in County Offaly and Forest Upper,

Forest Lower, Coolnavarnoga, Coolaghy, Kilbride, Ballymorris,

Cooltederry and Bracklone Co. Laois.

I, Conor McNamara confirm that I am the owner of the lands identified on the map attached to this letter and I am aware of and consent to the application by Statkraft Ireland for planning permission for a renewable energy project on lands at Barranaghs, Garryhinch, Annamore in County Offaly and Forest Upper, Forest Lower, Coolnavarnoga, Coolaghy, Kilbride, Ballymorris, Cooltederry and Bracklone Co. Laois.

The proposed works are described in the plans and particulars which are to be submitted with the planning application. I confirm that I have been shown the proposed peat deposition locations on a map.

I confirm that I am aware of the proposed project, the potential benefits of the proposed project and the potential impacts of the proposed project. I am supportive of the development of the project.

Yours sincerely,

Conor McNamara

Con Mr Nanana

The Planning Department
Offaly County Council
Aras an Chontae, Charleville Road,
Tullamore
Co. Offaly
R35 F893

Date: 23/09/2024

Dear Sirs,

Re:

Planning Application by Statkraft Ireland

Proposed Renewable Energy Project development in the townlands of Barranaghs, Garryhinch, Annamore in County Offaly and Forest Lower, Forest Upper, Coolnavarnoga, Coolaghy, Kilbride, Ballymorris, Cooltederry

and Bracklone Co. Laois.

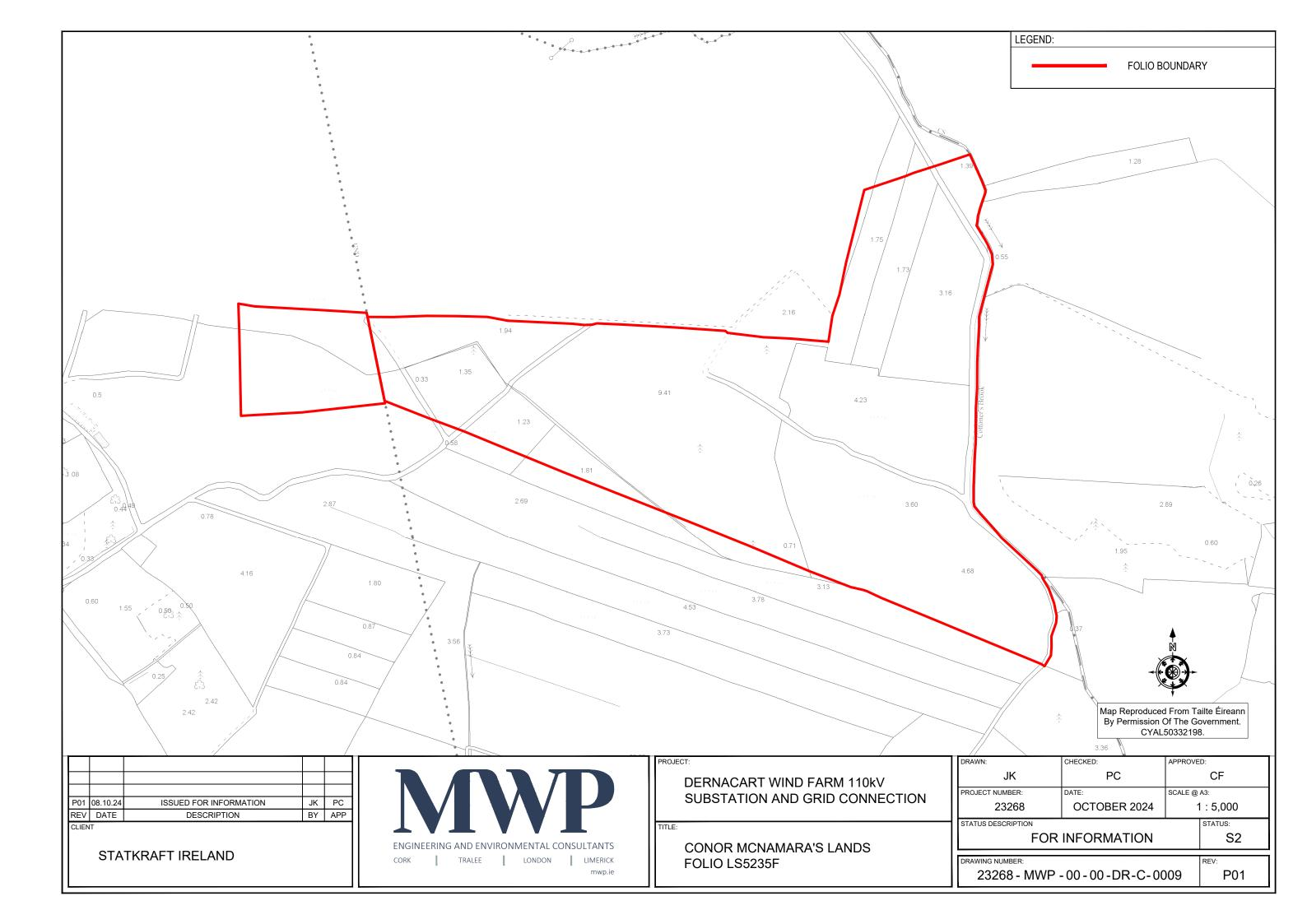
I, Conor McNamara confirm that I am the owner of the lands identified on the map attached to this letter and I am aware of and consent to the application by Statkraft Ireland for planning permission for a renewable energy project on lands at Barranaghs, Garryhinch, Annamore in County Offaly and Forest Lower, Forest Upper, Coolnavarnoga, Coolaghy, Kilbride, Ballymorris, Cooltederry and Bracklone Co. Laois.

The proposed works are described in the plans and particulars which are to be submitted with the planning application. I confirm that I have been shown the proposed peat deposition locations on a map.

I confirm that I am aware of the proposed project, the potential benefits of the proposed project and the potential impacts of the proposed project. I am supportive of the development of the project.

Yours sincerely,

Conor McNamara



An Bord Pleanala 64 Marlborough St Rotunda, Dublin 1 D01 V902

Date: 15/08/2024

Dear Sir/Madam,

Re:

Planning Application by Statkraft Ireland

Proposed Renewable Energy Project development in the townlands of Barranaghs, Garryhinch, Annamore in County Offaly and Forest Upper, Forest Lower, Coolnavarnoga, Coolaghy, Kilbride, Ballymorris,

Cooltederry and Bracklone Co. Laois.

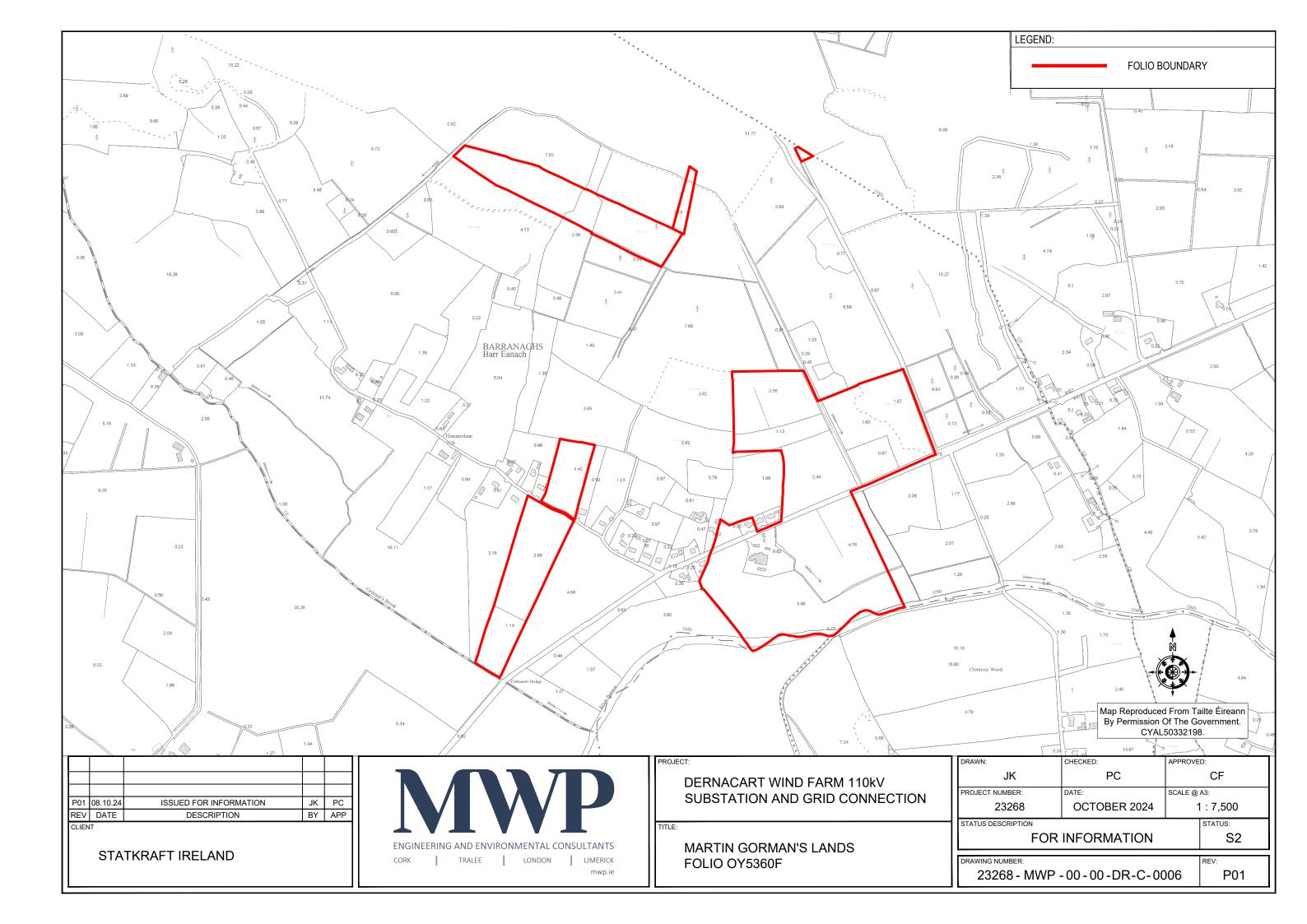
I, Martin Gorman confirm that I am the owner of the lands, Folio OY5360F identified on the map attached to this letter and I am aware of and consent to the application by Statkraft Ireland for planning permission for a renewable energy project on lands at Barranaghs, Garryhinch, Annamore in County Offaly and Forest Upper, Forest Lower, Coolnavarnoga, Coolaghy, Kilbride, Ballymorris, Cooltederry and Bracklone Co. Laois.

The proposed works are described in the plans and particulars which are to be submitted with the planning application. I confirm that I have been shown the proposed development details on a map.

I confirm that I am aware of the proposed project, the potential benefits of the proposed project and the potential impacts of the proposed project. I am supportive of the development of the project and I consent to the planning application for these works on my lands.

Yours sincerely,

Martin Gorman



An Bord Pleanala 64 Marlborough St Rotunda, Dublin 1 D01 V902

Date: / / 2024

Dear Sir/Madam,

Re:

Planning Application by Statkraft Ireland

Proposed Renewable Energy Project development in the townlands of Barranaghs,

Garryhinch, Annamore in County Offaly and Forest Upper, Forest Lower,

Coolnavarnoga, Coolaghy, Kilbride, Ballymorris, Cooltederry and

Bracklone, Co. Laois.

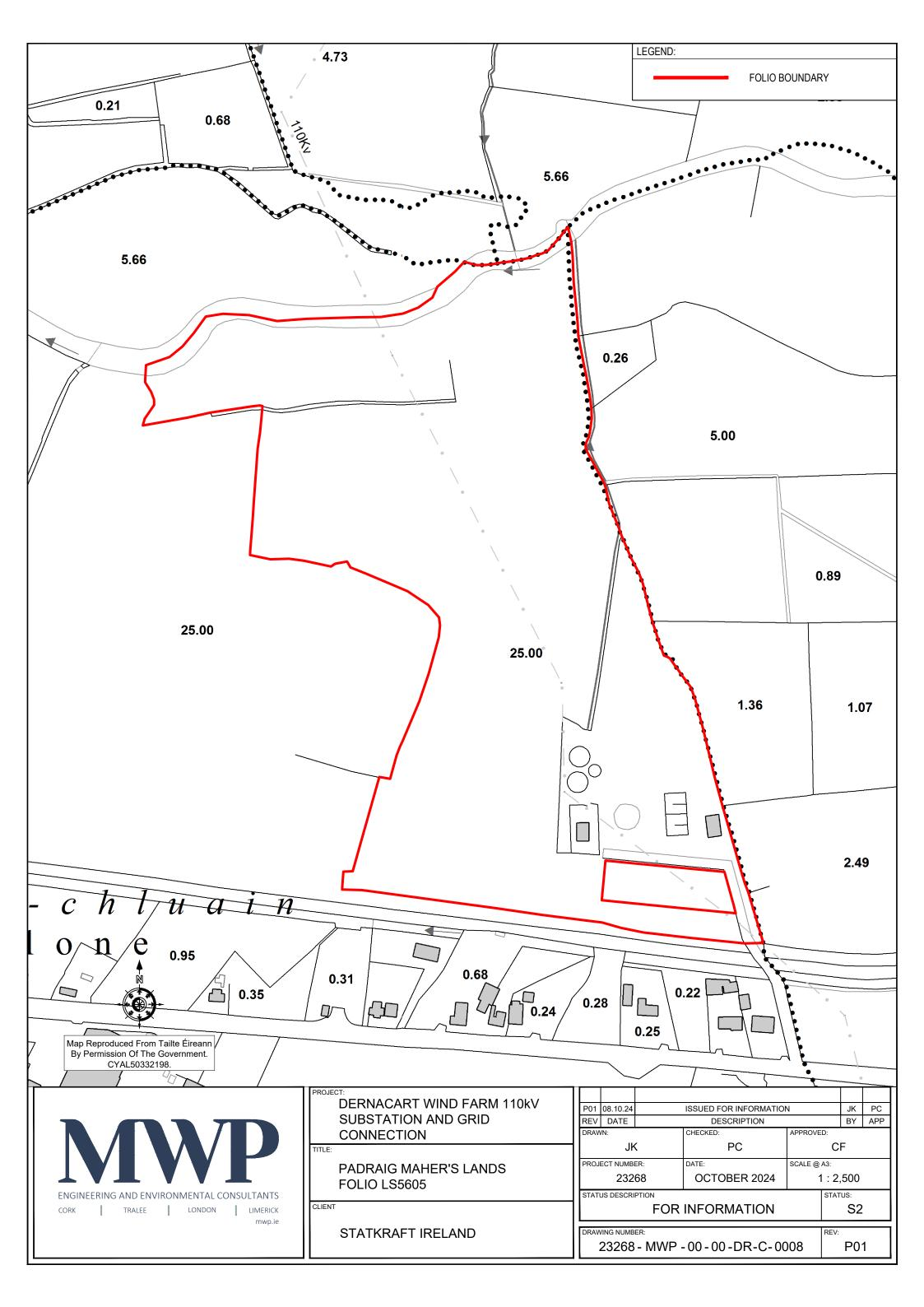
I, Padraig Maher confirm that I am the owner of the lands, Folio LS5605 identified on the map attached to this letter and I am aware of and consent to the application by Statkraft Ireland for planning permission for a renewable energy project on lands at Barranaghs, Garryhinch, Annamore in County Offaly and Forest Upper, Forest Lower, Coolnavarnoga, Coolaghy, Kilbride, Ballymorris, Cooltederry and Bracklone Co. Laois.

The proposed works are described in the plans and particulars which are to be submitted with the planning application. I confirm that I have been shown the proposed development details pertaining to my land on a map.

I confirm that I am aware of the proposed project, the potential benefits of the proposed project and the potential impacts of the proposed project. I am supportive of the development of the project and I consent to the planning application for these works on my lands.

Yours sincerely,

Padraig Maher



An Bord Pleanala 64 Marlborough St Rotunda, Dublin 1 D01 V902

Date: 1618 / 2024

Dear Sir/Madam,

Re:

Planning Application by Statkraft Ireland

Proposed Renewable Energy Project development in the townlands of Barranaghs, Garryhinch, Annamore in County Offaly and Forest Upper, Forest Lower, Coolnavarnoga, Coolaghy, Kilbride, Ballymorris, Cooltederry and

Bracklone Co. Laois.

I, William Honner confirm that I am the owner of the lands, Folio OY8018 identified on the map attached to this letter and I am aware of and consent to the application by Statkraft Ireland for planning permission for a renewable energy project on lands at Barranaghs, Garryhinch, Annamore in County Offaly and Forest Upper, Forest Lower, Coolnavarnoga, Coolaghy, Kilbride, Ballymorris, Cooltederry and Bracklone Co. Laois.

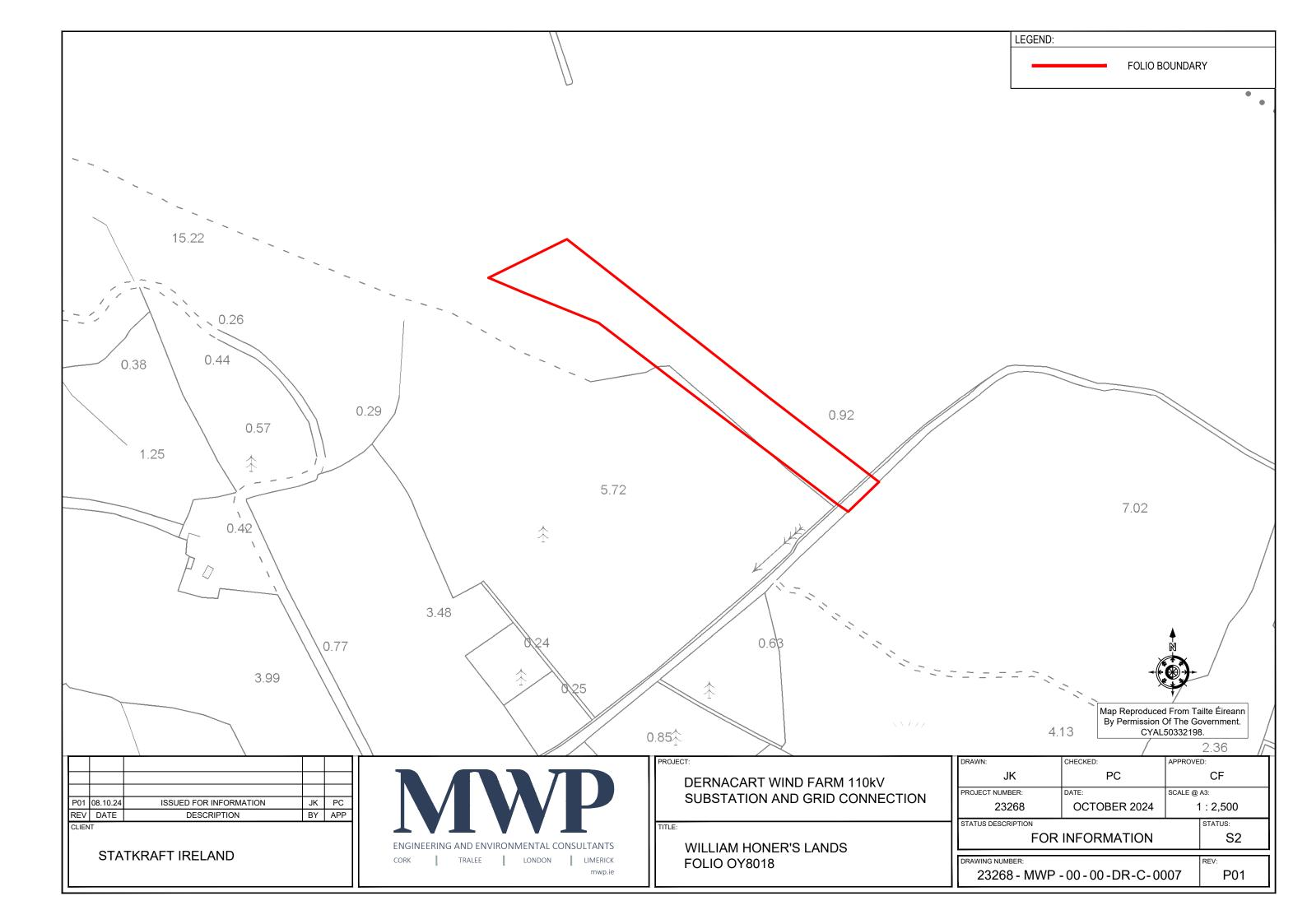
The proposed works are described in the plans and particulars which are to be submitted with the planning application. I confirm that I have been shown the proposed development details on a map.

I confirm that I am aware of the proposed project, the potential benefits of the proposed project and the potential impacts of the proposed project. I am supportive of the development of the project and I consent to the planning application for these works on my lands.

Yours sincerely,

wellston

Robert Honner





Strategic Infrastructure Development (SID) An Bord Pleanála 64 Marlborough Street Dublin 1 Our Ref: CLS_ABP_LTR_624

04th October 2024

Re: Letter of consent regarding the Planning Application by Statkraft Ireland Limited for the Dernacart Wayleave Cables as it relates to Coillte CGA property in Co. Offaly

Dear Sir/Madam,

This letter refers to the estate, right and title of Coillte CGA in the property known as Barranaghs, Co. Offaly which property is outlined in red on the indicative map ("Map 1") attached hereto (hereinafter called "the Property").

We refer to the proposal by Statkraft Ireland Limited to install wayleave cables and associated roading requirements on the Property as part of the Dernacart Wind Farm. The proposed locations of the above as it concerns the Property are shown on Map 1 attached hereto. We wish to advise that we have no objection in principle to the submission of a planning application which solely relates to the proposal to locate cabling requirements and associated roading on the Property in the manner illustrated in Map 1 and hereby furnish this letter for the purposes of consent only to the submission of this application by Statkraft Ireland Limited.

Please note that this letter is not and shall not constitute a note or memorandum in writing for the purposes of Section 51 of the Land and Conveyancing Law Reform Act, 2009.

Yours faithfully,

Ashley Culbert
On behalf of Coillte CGA

Coillte, Dublin Road, Newtownmountkennedy, Co. Wicklow, A63 DN25, Ireland.

T 0818 367 378 E info@coillte.ie W www.coillte.ie

